Clark County Multi-Species Habitat Conservation Plan Amendment: Progress Update

Patricia Valcarcel, Al Pfister, and Chris Zumwalt

August 15, 2022

DCP Annual Symposium

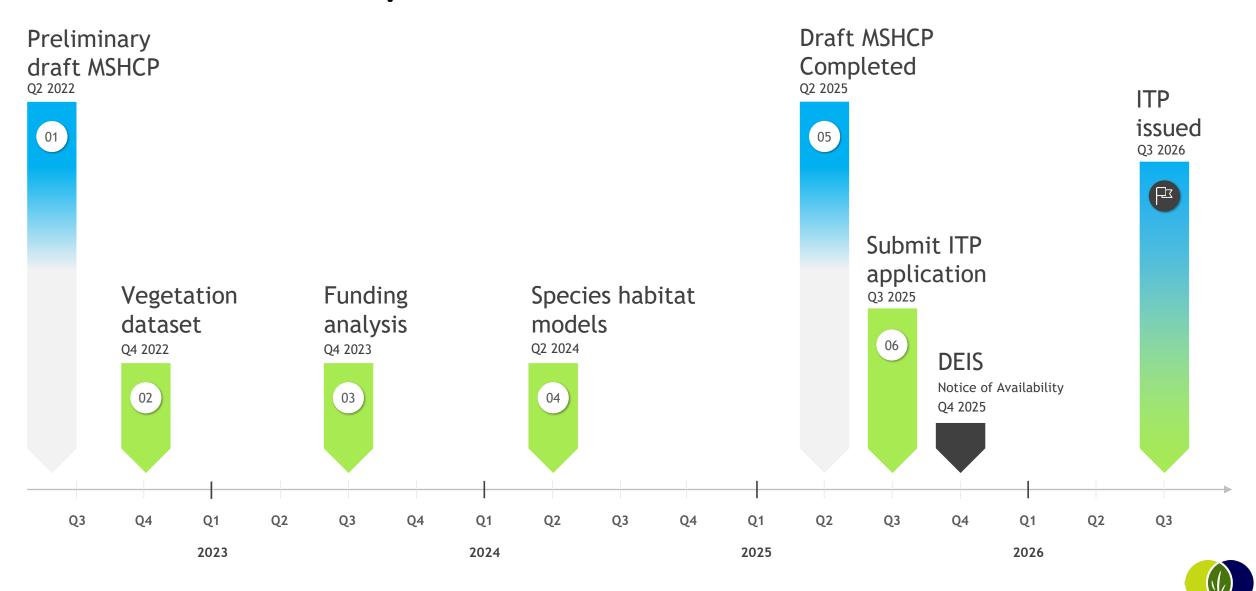


MSHCP Amendment Progress

- Anticipated timeline
- Covered Species
- Climate change and the MSHCP
- Biological Goals and Objectives
- Plan Area
- Habitat Quantification Analysis



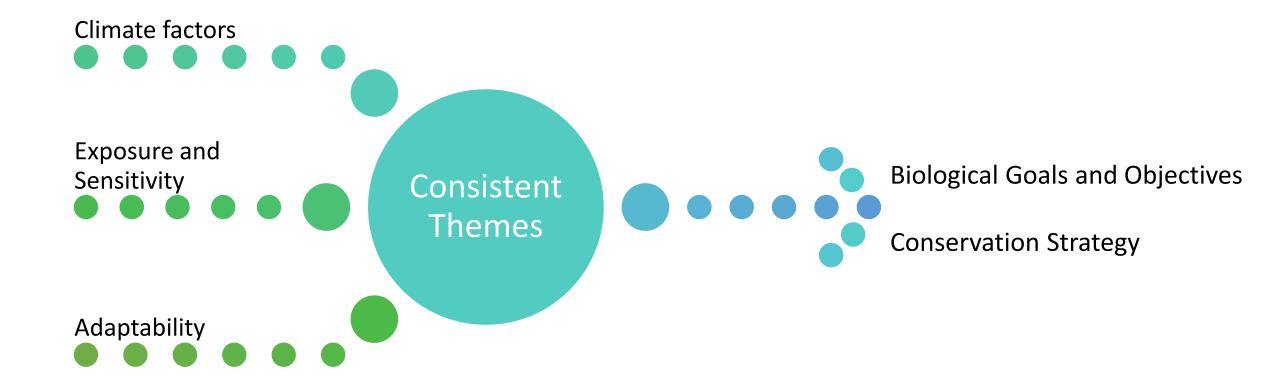
Anticipated Timeline



Covered Species	

Wildlife	Plants
desert tortoise (Gopherus agassizii)	sticky ringstem (Anulocaulis leiosolenus var. leiosolenus)
banded Gila monster (Heloderma suspectum cinctum)	Las Vegas bearpoppy (Arctomecon californica)
golden eagle (Aquila chrysaetos)	threecorner milkvetch (Astragalus geyeri var. triquetrus)
burrowing owl (Athene cunicularia)	alkali mariposa lily (Calochortus striatus)
yellow-billed cuckoo (Coccyzus americanus)	Blue Diamond cholla (Cylindropuntia multigeniculata)
gilded flicker (Colaptes chrysoides)	silverleaf sunray (Enceliopsis argophylla)
southwestern willow flycatcher (Empidonax traillii extimus)	Pahrump valley buckwheat (Eriogonum bifurcatum)
loggerhead shrike (Lanius ludovicianus)	Las Vegas buckwheat (Eriogonum corymbosum var. nilesii)
Ridgway's rail (Rallus obsoletus yumanensis)	sticky buckwheat (Eriogonum viscidulum)
Bendire's thrasher (Toxostoma bendirei)	white-margined beardtongue (Penstemon albomarginatus)
Le Conte's thrasher (Toxostoma lecontei)	Parish phacelia (Phacelia parishii)
Arizona Bell's vireo (Vireo bellii arizonae)	St. George blue-eyed grass (Sisyrinchium radicatum)
desert pocket mouse (Chaetodipus penicillatus)	Joshua tree (Yucca brevifolia)
Townsend's big eared bat (Corynorhinus townsendii)	
spotted bat (Euderma maculatum)	

Climate-Informed MSHCP Amendment






Biological Goals and Objectives

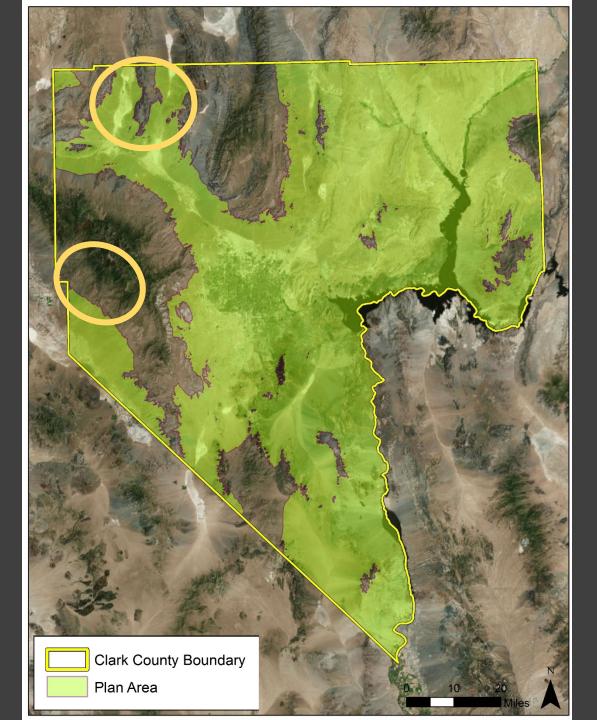








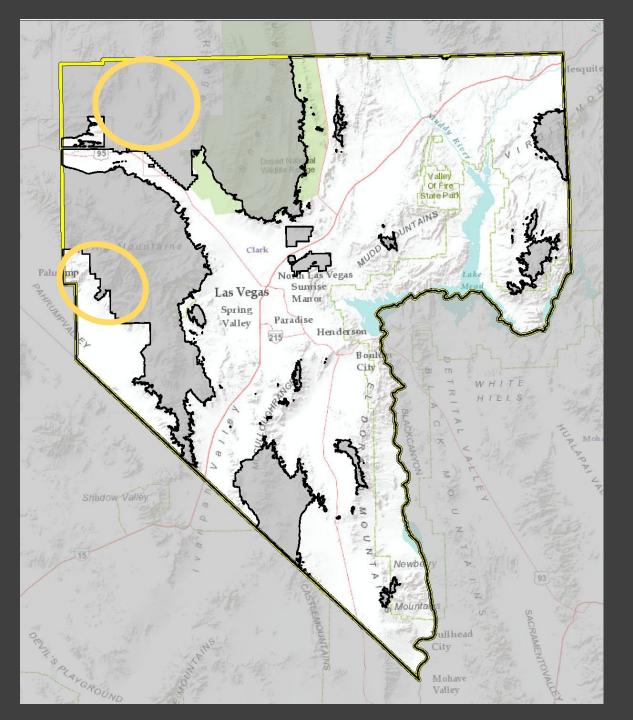




Plan Area

- Below 4,000 feet
- Modifications
 - Excluding some DoD lands
 - Adding lands above 4,000 feet in one proposed reserve





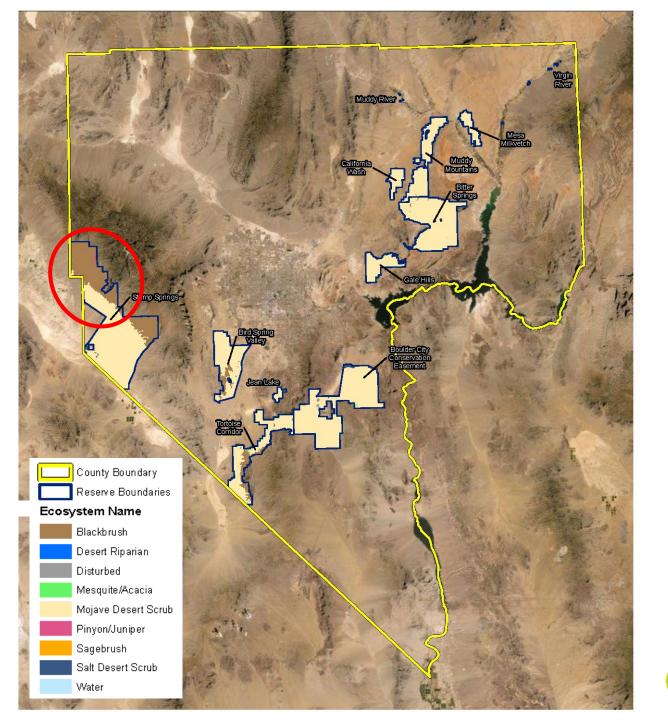
Plan Area

- Below 4,000 feet
- Modifications
 - Excluding some DoD lands
 - Adding lands above 4,000 feet in one proposed reserve



Reserve System

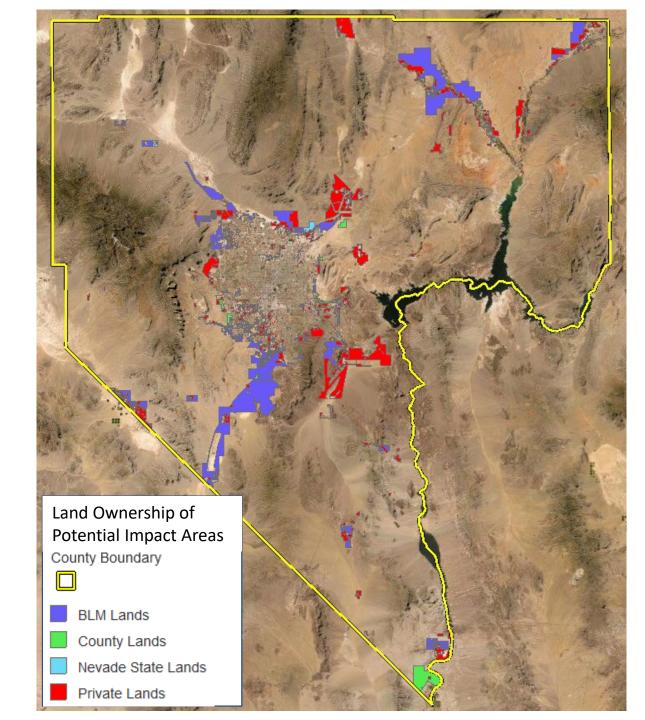
- Nine reserves on public lands
 - Stump Springs expanded above 4,000 feet for climate change adaptation/resilience
- Three reserves on private lands
 - Riparian habitats
 - Mojave Desert scrub (BCCE)

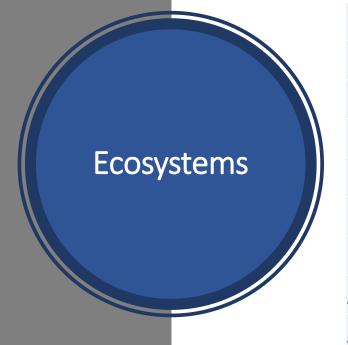




Potential Impact Areas

- Potential impact area 289,565 acres
 - Undeveloped private parcels
 - County or State-owned lands
 - Disposal lands
- MSHCP Amendment/ITP maximum impact - 215,000 acres





Faccional	Acres in Potential	Acres in Current
Ecosystem	Impact Area	Reserve System
Blackbrush	5,160	71,397
Desert riparian	5,526	414
Disturbed	1	392
Mesquite/Acacia	3,025	2929
Mojave Desert scrub	266,413	359,820
Pinyon/Juniper	0	698
Playa	3,634	0
Sagebrush	0	27
Salt desert scrub	5,750	2497
Water	55	14

Habitat Quality Analysis

- Several covered species interact and utilize similar habitat types
 - Species with similar habitat needs were analyzed together
 - Minimizing tracking by single species

ECOSYSTEM/HABITAT ASSOCIATION	COVERED SPECIES	
Mojave Desert Scrub and Mesquite/Acacia Ecosystems	 desert tortoise banded Gila monster golden eagle burrowing owl loggerhead shrike LeConte's thrasher Arizona Bell's vireo desert pocket mouse Townsend's big-eared bat spotted bat 	
Blackbrush Ecosystem	 gilded flicker Bendire's thrasher Joshua tree Blue Diamond cholla 	
Desert Riparian Scrub and Woodland Ecosystem	western yellow-billed cuckoosouthwestern willow flycatcher	
Desert Riparian Marsh Ecosystem	Yuma Ridgway's rail	
Hydrology Dependent Ecosystem	alkali mariposa lilyParish's phaceliaSt. George's blue-eyed grass	
Wind-blown Sand	Threecorner milkvetch	
Gypsiferous Soil	 sticky ringstem Las Vegas bearpoppy silverleaf sunray Las Vegas buckwheat Mojave poppy bee 	
Sandy Soil	sticky buckwheatwhite-margined beardtongue	
Playa Ecosystem	Pahrump Valley buckwheat	



Habitat Quality

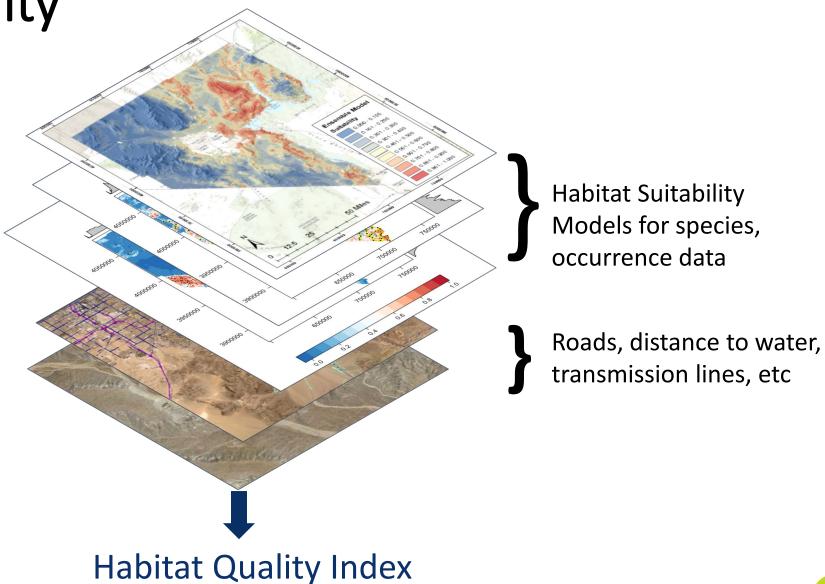
- Roads
 - Unfenced vs Fenced
 - Proxy for disturbance
 - Invasive plants
 - Dust
 - Noise
- Transmission towers
 - Predator nest resource
 - Proxy for disturbance (maintenance roads)





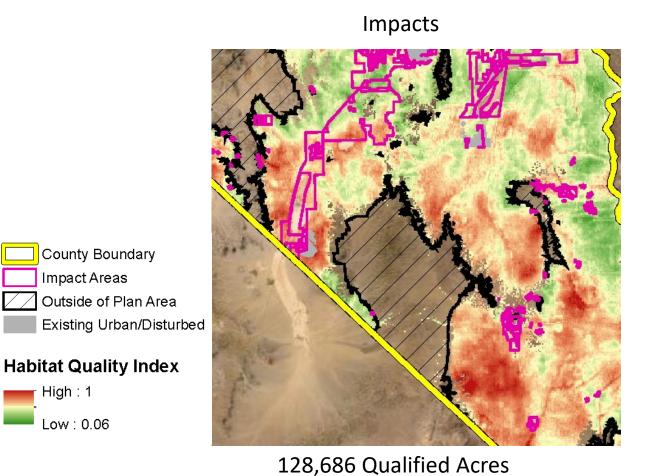
Habitat Quality

Analysis





Habitat Quality Analysis – Mojave Desert Scrub and Mesquite-Acacia



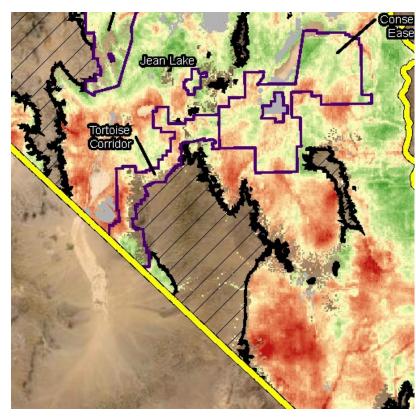
County Boundary

Impact Areas

High: 1

ow: 0.06

Reserve System



155,385 Qualified Acres



Next Steps

- Habitat quality models
 - Final feedback from the Service
 - Revised data (species models and vegetation data)
- Permittee review of draft documents
- Ongoing coordination with BLM and Service on the Reserve System



Patricia Valcarcel, CWB

valcarcel@wra-ca.com 415-524-7542

• SAN RAFAEL • EMERYVILLE • PETALUMA • SAN DIEGO













